

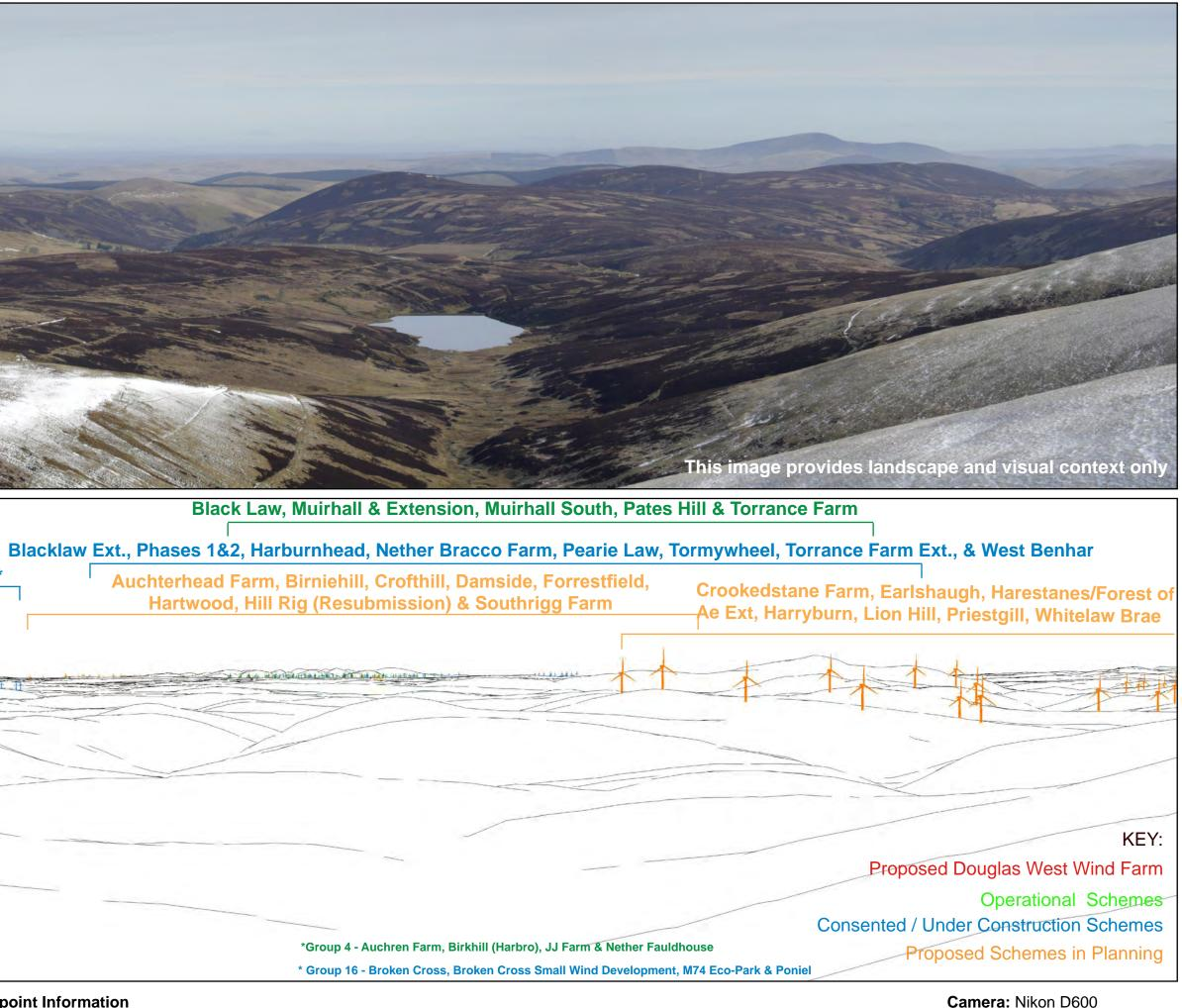
Viewpoint 12: Southern Upland Way, Lowther - Sheet 1 of 4 **Douglas West Wind Farm** - Amendments to Consented Development Pegasus





Viewpoint Information **OS Reference:** E 288768 N 610954 Ground level: 670m (AOD)

Bearing to centre of photograph: 341.18° Principal distance: 500mm




Distance to nearest turbine: 21754m (T13) Angle of view: 90 degrees (cylindrical projection)

Lens: 50mm Fixed Focal Lens Height: 1.5m Date & Time:02.04.2015-16.14

A CAR			
/	//		
$\leq 1$			
	/		







Viewpoint Information OS Reference: E 288768 N 610954 Ground level: 670m (AOD)

Bearing to centre of wireline: 341.7°

Angle of view: 53.5 degrees (planar projection)Distance to nearest turbine: 21754m (T13)Principal distance: 812.5mm Paper size: 841 x 297 mm (half A1) Correct printed image size: 820 x 260mm

Camera: Nikon D600 Lens: 50mm Fixed Focal Lens Height: 1.5m Date & Time:02.04.2015-16.14









Viewpoint Information OS Reference: E 288768 N 610954 Ground level: 670m (AOD)

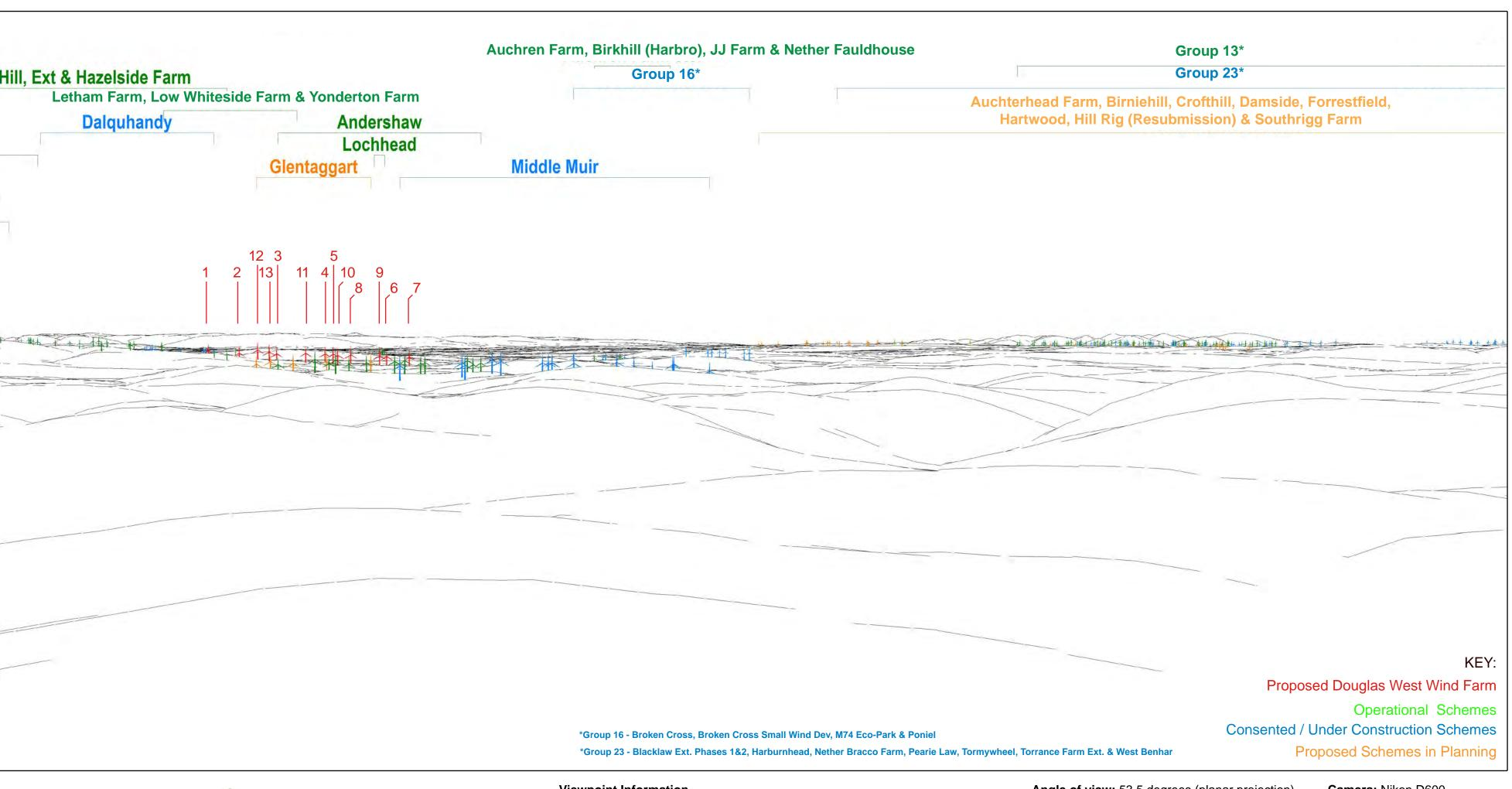
Angle of view: 53.5 degrees (planar projection) Distance to nearest turbine: 21754m (T13) Principal distance: 812.5mm Bearing to centre of photomontage: 341.7° Paper size: 841 x 297 mm (half A1) Correct printed image size: 820 x 260mm

**Camera:** Nikon D600 **Lens:** 50mm Fixed Focal Lens Height: 1.5m Date & Time:02.04.2015-16.14

		T.		Hagshaw
				Nutberry
			Galawhistle	
Androh 9 Over Enoch	Diantura Muin 9 Fut	Calden Water Cathlein I	Dress Mast Dreymosotle, Militales, 9 Milit	Auchrobert
		, Calder Water, Cathkin E	Braes, West Browncastle, Whitelee & Whit	
Kennoxhead & Penb	oreck		Cumberhead	
Whitelee Ext 3			Kype Muir, Ext & South Priorhill	
A REAL MAN AND AND A REAL AND	tille and the second and the	the set at a the track of a the track of a		A A A A A A A A A A A A A A A A A A A

Viewpoint 12: Southern Upland Way, Lowther - Sheet 4 of 4 **Douglas West Wind Farm** - Amendments to Consented Development





Viewpoint Information **OS Reference:** E 288768 N 610954 Ground level: 670m (AOD)

Distance to nearest turbine: 21754m (T13) Bearing to centre of wireline: 341.7°



Angle of view: 53.5 degrees (planar projection) Principal distance: 812.5mm Paper size: 841 x 297 mm (half A1) Correct printed image size: 820 x 260mm

Camera: Nikon D600 Lens: 50mm Fixed Focal Lens Height: 1.5m Date & Time:02.04.2015-16.14