Hagshaw Energy Cluster Western Expansion | Phase 1

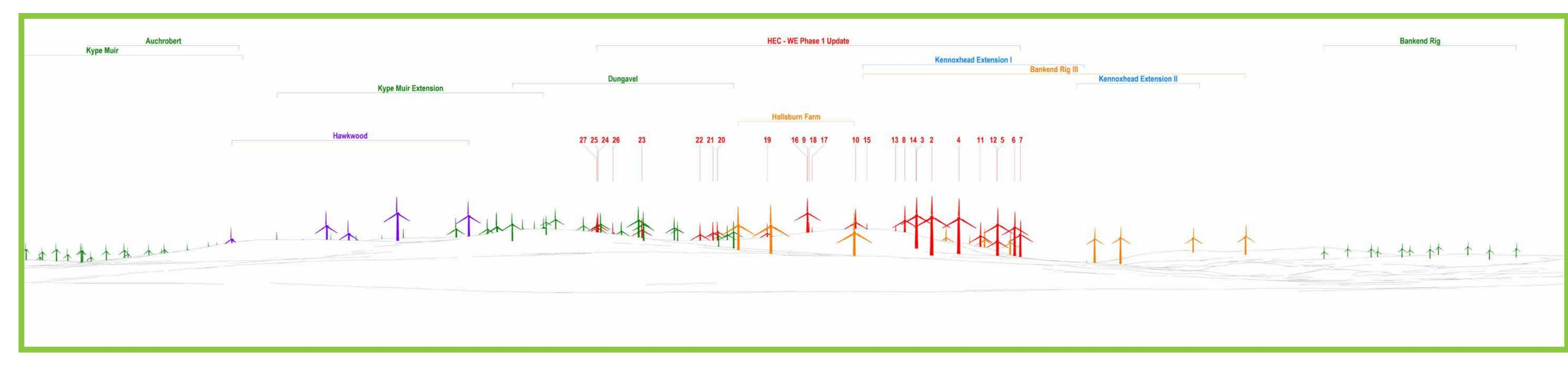
Visualisations of the Wind Turbine Component

The following visualisations provide an indication of what the wind turbine component of the proposed development would look like from Drumclog, and The River Ayr Way (south of Muirkirk).

Viewpoint 1: Drumclog



Baseline photograph showing the current view looking southeast from Drumclog.




Cumulative bare-earth wireline view looking southeast from Drumclog showing the proposed development turbines in red, consented but not yet built turbines in blue, operational/under construction turbines in green, in-planning turbines in orange, and Scoping stage turbines in purple.

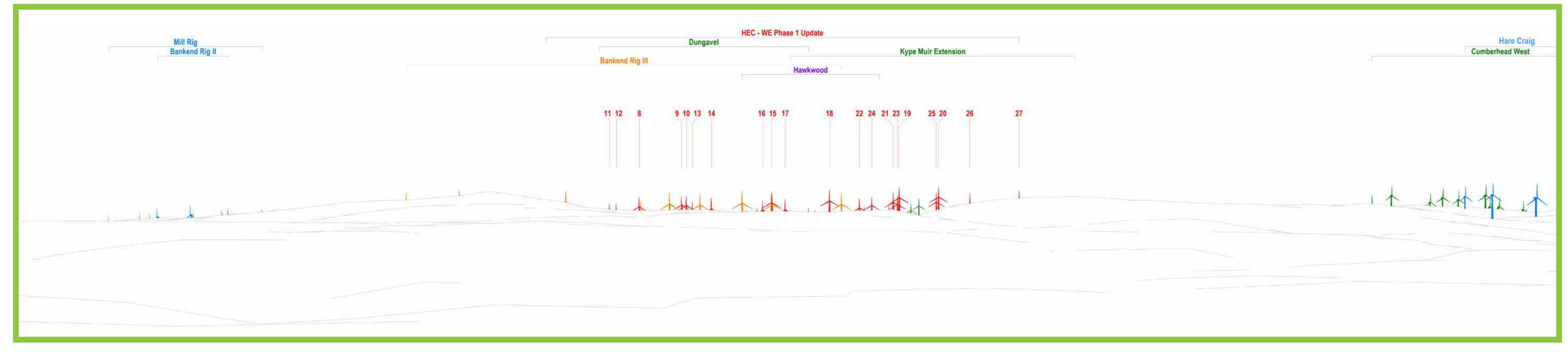


Photomontage showing how the proposed development would look, in combination with all other cumulative projects (except those in Scoping) shown on the wireline above, when looking southeast from Drumclog.


Viewpoint 3: River Ayr Way



Baseline photograph showing the current view looking north from the River Ayr Way south of Muirkirk.



Cumulative bare-earth wireline view looking north from The Rive Ayr Way showing the proposed development turbines in red, consented but not yet built turbines in blue, operational/under construction turbines in green, in-planning turbines in orange, and Scoping stage turbines in purple.



Photomontage showing how the proposed development would look, in combination with all other cumulative projects (except those in Scoping) shown on the wireline above, when looking north from The River Ayr Way.



Hidden Area